

Leon County Department of Development Support and Environmental Management

Street Naming and Renaming Notification Information

For

Leon County And The City of Tallahassee, FL.

September 2022





Leon County Department of Development Support and Environmental Management



DATE: September 2022

TO: Distribution List

FROM: Lisa Scott, Leon County Addressing Program Coordinator

SUBJECT: Street Name Notification for Leon County and the City of

Tallahassee Florida from July through September 2022

The Department of Development Support and Environmental Management has approved this information packet for both Leon County and the City of Tallahassee. A location map of each street is included for reference.

Leon County Jurisdiction New Street Name Notices

In Township and Section, 12-10, 1N 2E - *Jessmarie Place Unrecorded Subdivision* with a new street of "*Jessmarie Pl.*," the roadway is private with an address range of: 9000 - 9010.

In Township and Section 12-20, 1N 2E – *Summerhill Estates a Public Subdivision*. With the following new street names pending construction:

- Tavernier Trl with an address range of 100 500.
- Napa Ct extended with an address range of 7004 7300.
- Abaco Ter with an address range of 650 750.

In Township and Section 14-23, 2N 1E – *Front Porch Farms 2.1.9 Subdivision* with a new private street name of "*Porch Farm Way*" pending construction with an address range of 6700 – 6735.



The City of Tallahassee Jurisdiction Street Renaming Notifications

For additional information contact the City of Tallahassee Growth Management Department at (850) 891-7100 or by email at Addressing@talgov.com

Located in Carroll South and Morrill Heights Recorded Subdivisions - In Township 41-01, 1S 1W. A portion of the South Bronough Street from FAMU Way to Palmer Avenue West is approved for renaming to "CARRIE PITTMAN MEEK STREET". The street name change becomes effective October 28, 2022. Please update your tracking systems accordingly.

• Special Note:

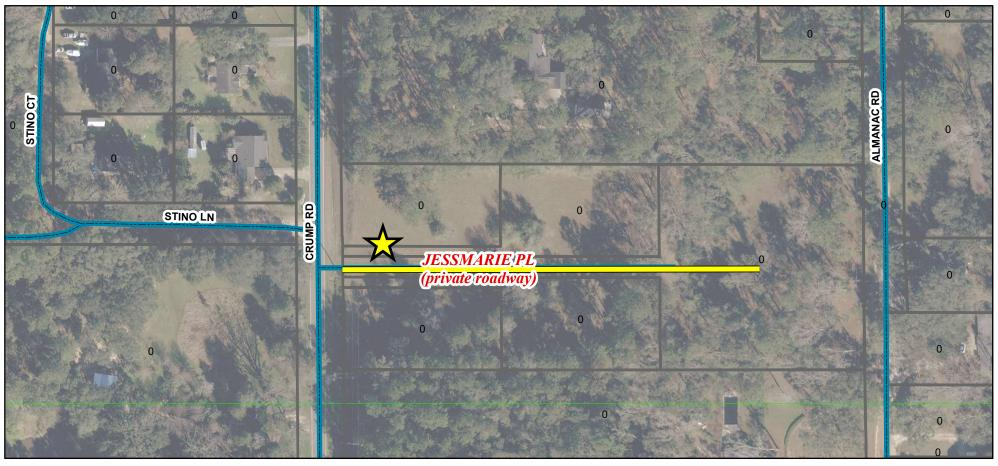
The short, segmented portion of South Bronough Street branching south off Blount Street has been abandon and the address of *1018 South Bronough Street* is now being tracked as 305 Blount St. Effective Immediately (see map attached for location).

In Township and Section – 41-01, 1S 1W. A portion of *Suwannee Street from Myers Park Drive* to *South Gadsden Street* has been approved for renaming to "*ADDERLEY WAY*". The street name change becomes effective October 28, 2022. Please update your tracking systems accordingly.



New Street Name Notification Map for Leon County FL.

Leon County Addressing Unit Department of Development Support and Environmental Management







Jessmarie Place Unrecorded Subdivision Located in Township and Section 12-10, 1N 2E

Jessmarie Pl. Address range: 9000 - 9010 Street is private

For street sign information contact the Leon County Public Works, Sign Shop Division at (850) 606-1400.

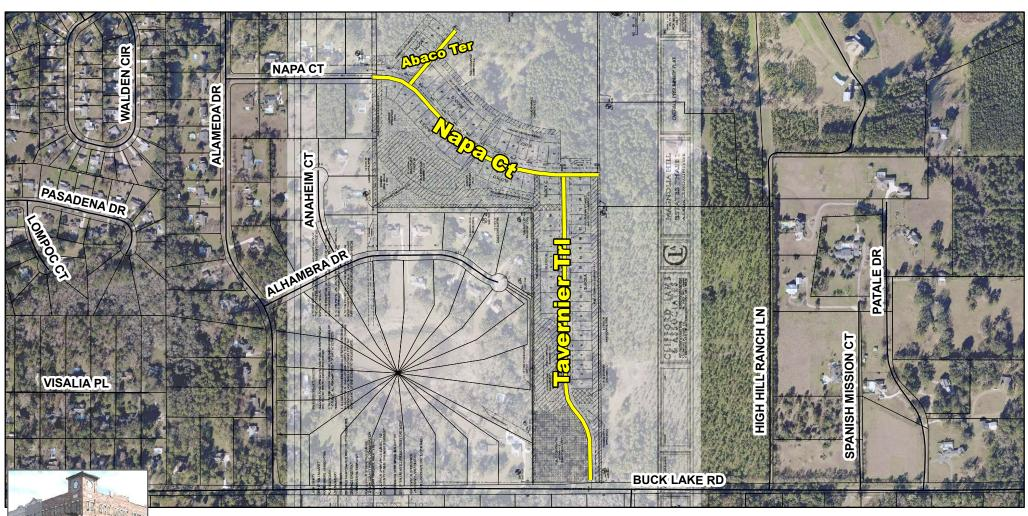




TE: This product has been compiled from the most accurate source data from Leon. Countly the City of Inlatanesse, and the Leon County Property Appraiser's Office. However, this product is for reference purposes only and in not be locurated use and age document or surely restrument. Any reliance on the information contained herein is at the user's own risks." Leon County, the City of Inlatanesse, and the Leon County hereopy Appraiser's Office assume no expensibility for any use of the information contained herein or any loss reliably therefore.



New Street Name Notification Map for Leon County FL Leon County Addressing Unit Department of Development Support and Environmental Management



Summerhill Estates Subdivision In Township and Section 12-20, (1N 2E)

Tavernier Trl. address range is: 100 - 500 Abaco Ter. address range is: 650 - 750 Napa Ct (Extension) address range is; 7004 - 7300

Contact the LC/PW Department at (850) 606-1400 for street sign information.





TE: This product has been compiled from the most accurate source data from Leon County, the City of Tallahassee, and the Leon County Property Appraiser's Office. However, this product is for reference purposes only and is not to be construed as a legal document or survey instrument. Any reliance on the information contained herein is at the user's own risk. Leon County, the City of Tallahassee, and the Leon County Property Appraiser's Office assume no responsibility for any use of the information contained herein or any loss resulting therefore.


Renaissance Center
2nd Floor 435 N. Macomb St.
Tallahassee, FL 3230,
Phone: (850) 606-1300
Fax:(850) 606-1301
Drawn by Leon County Addressing Staff
Sentember 2022



New Street Name Notification Map for Leon County FL.

Leon County Addressing Unit Department of Development Support and Environmental Management







Front Porch Farms a Private 2.1.9 Subdivision In Township and Section 14-23, 2N 1E

Porch Farm Way
The address range is: 6700-6735
This private street is Pending Construction.

For street sign information contact the Leon County Public Works Sign Shop Division at (850) 606-1400.





TE: This product has been compiled from the most accurate source data from Lean County, the City of Tailahassee, and the Lean County Property and is not be be construed as a legal adocument or survey instrument. Any reliance on the information contained herein is at the user's own risk. Lean County, the City of Tailahassee, and the Lean County Property Appraiser's Office assume no responsibility for any use of the information contained herein or any loss resulting therefore.



Leon County and the City of Tallahassee Street Renaming Notification Map Department of Development Support and Environmental Management Leon County Addressing Unit







TE: This product has been compiled from the most accurate source data from Leon County, the City of Tallahassee, and the Leon County Property Appraiser's Office. However, this product is for reference purposes only and is not to be construed as a legal document or survey instrument. Any reliance on the information contained herein is at the user's own risk. Leon County, the City of Tallahassee, and the Leon County Property Appraiser's Office assume no responsibility for any use of the information contained herein

Located in the Carroll South and Morrill Heights Subdivisions In Township and Section 41-01, 1S 1W

South Bronough Street from FAMU Way to Palmer Avenue West has been approved for renaming to:

Carrie Pittman Meek Street Effective Date of Change: October 28, 2022

Address assignments are provided through the City of Tallahassee Growth Management Department (TGM).

For additional addressing information contact TGM Staff at (850) 891-7100.

Drawn by Leon County Addressing Staff
September 2022
Renaissance Center, 2nd Floor
435 N. Macomb St.
Tallahassee, FL 32301
Phone: (850) 606-1300
Fax: (850) 606-1301



Leon County and the City of Tallahassee Street Renaming Notification Map Department of Development Support and Environmental Management Leon County Addressing Unit



Drawn by Leon County Addressing Staff
September 2022
Renaissance Center, 2nd Floor
435 N. Macomb St.
Tallahassee, FL 32301
Phone: (850) 606-1300
Fax: (850) 606-1301

Located in Township and Section 41-01, 1S 1W

Suwannee Street from Myers Park Drive to South Gadsden Street has been Renamed to:

Adderley Way

Effective Date of Change: October 28, 2022

Address assignments are provided through the City of Tallahassee Growth Management (TGM). For additional addressing information contact TGM Staff at (850) 891-7100.

